

25-26 July 2022 Vienna

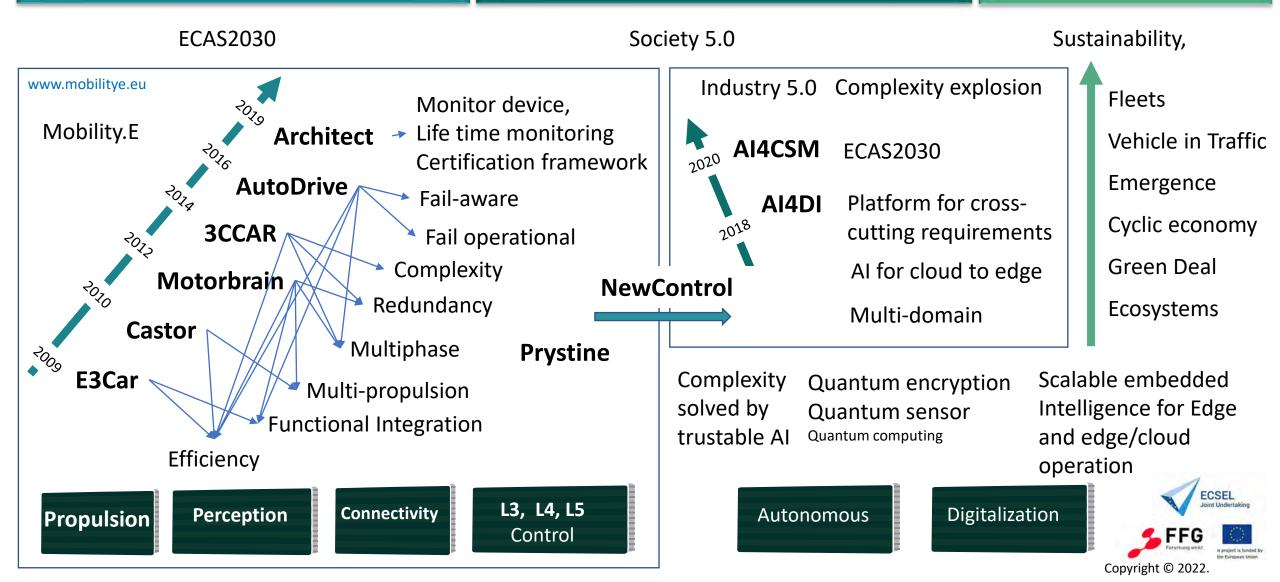
The Future of Decision Making in SAR Quantum technology & distributed intelligence

Future of Decision making on the edge with input from corner stone projects

ECO Design, Efficiency, Material substitution, reduce yield losses

Carbon dept visibility, environment impact bill, supply chain resources,

components and data for cyclic economy



Methods to improve signal quality during the past decade since computing power becomes more cheap and available everywhere



Filter, estimations, noise reduction, Kalman......

Time Update ("Predict")

- 1. Extrapolate the state $\widehat{x}_{n+1,n} = F\widehat{x}_{n,n} + Gu_n$
- 2. Extrapolate uncertainty

$$\boldsymbol{P}_{n+1,n} = \boldsymbol{F}\boldsymbol{P}_{n,n}\boldsymbol{F}^T + \boldsymbol{Q}$$

Measurement Update ("Correct")

1. Compute the Kalman Gain

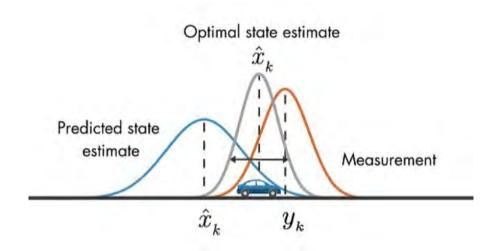
$$K_n = P_{n,n-1}H^T(HP_{n,n-1}H^T + R_n)^{-1}$$

2. Update estimate with measurement

$$\widehat{x}_{n,n} = \widehat{x}_{n,n-1} + K_n(z_n - H\widehat{x}_{n,n-1})$$

3. Update the estimate uncertainty

$$P_{n,n} = (I - K_n H) P_{n,n-1} (I - K_n H)^T + K_n R_n K_n^T$$



Initial Estimate: $\widehat{\pmb{x}}_{0,0}$, $\pmb{P}_{0,0}$

Search and Rescue (SAR) in sub-terrain operation

Sub-surface, no satellite connection, distributed intelligence -> Sensor for magnetic field navigation, federated learning....





The Urban Operational Environment must be understood in all levels of movement the "Triple S".



Super-surface, surface and subsurface represent a contiguous operational space that must be considered in its entirety.



The experts in the Urban Operations
Support Cell assist HQ in understanding this
environment.

Context, situation, position assist in better understanding and decision-making.

Related requirements based on SAR in sub-urban context


- > Context awareness: to 'understand' the current situation
- > Accurate localization: to perform precise motion planning
- > Artificial Intelligence: to handle undefined situations
- Connectivity: to gain information beyond the own sensors
- Cooperativity: to anticipate and coordinate maneuvers together
- Digital Infrastructure: to give environmental information, more accurate localization and extended field-of-view beyond sensors

High potential technologies for disruptive innovations for the future information society

- 1. Perfect quantum correlations have double information than perfect classical correlation
- 2. Distributed intelligence in swarms enables Emergence, which means 1+1 is more then 2
- 3. Al-Edge Continuum for decentralizing the development from cloud to edge

"We have reasons to believe that quantum information is the key of the upcoming information era"

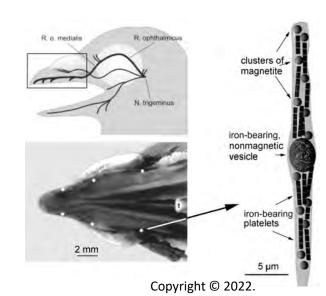
Collaboration is not only energy saving -> Navigation with magnetic map by swarm



Birds' Magnetic Sensor For Navigation Might Rely On Quantum Mechanics In Their Eyes

In the era of smartphones, getting home has never been easier, but for animals who have escaped the grasps of digital dependency, some pretty nifty adaptations for navigation have emerged. Some of the greatest migrators are birds, making enormous journeys year on year to nesting grounds and warmer climes, and it's long been suspected that the Earth's magnetic field has played an integral role in helping them work out where the hell they're going. Now, new research believes to have cracked the mechanism that underpins this magnetic sensor, revealing that a lot goes into a birds' eye view.

Published in the journal Nature, the study's insights hinged on a first-time achievement in producing the photoactive protein cryptochrome 4 (CRY4) successfully carried out by the study's first author Jingjing Xu, a doctoral student in Henrik Mouritsen of the University of Oldenburg's research group. This molecule is found in the retinas of birds but until now had never been produced in a lab. Xu was able to make CRY4 of several bird species by extracting its genetic code and combining it with bacterial cell cultures who would happily churn out an identical copy of the birds' proteins.



Co-existence of highly automated systems and less automated systems

Safety depends on the position tracking **Ambition** Ontologie agent, multi agent awarness **Swarm** Context awareness and continuous awareness on position Emergenz Task: find synergise **Ambition** Ontologie **Exact** individual agend relative Swarm position Agents navigate as swarm based on Magnetic field sensors How much can I change my direction to generate still stable movement for others to achieve more harmonious driving, avoid frictions, overload points and critical conditions. With controlled traffic flow conditions, where the driving not Gyro-Geosensor only depends on the single driver but also from the cooperation with other, Harmonization increases the overall for movement throughput. If the traffic is too dense throughput optimal due to safety

participants.

platoons

Traffic in industriell Environment and co-existence of autonomous and semi-automated mobile systems on street and logistical context

Swarm: Smart intralogistics Swarm: federated learning Transfer to Robotics Transfer to Robotics

distances, about Ai more knowledge from the other traffic

Environment

changes



Quantum correlations and advantages

Entanglement // Verschränkung

The Advantage of Quantum Correlations

The mutual information I(A:B) of two variables A and B quantifies the amount of information obtained about variable A, through the measurement of variable B.

Perfect classical correlations: $p(x,y) = p_x \delta_{xy} = \frac{1}{2} \delta_{00} + \frac{1}{2} \delta_{11} \Rightarrow I_c(A:B) = 1$

Perfect quantum correlations (entangled states):

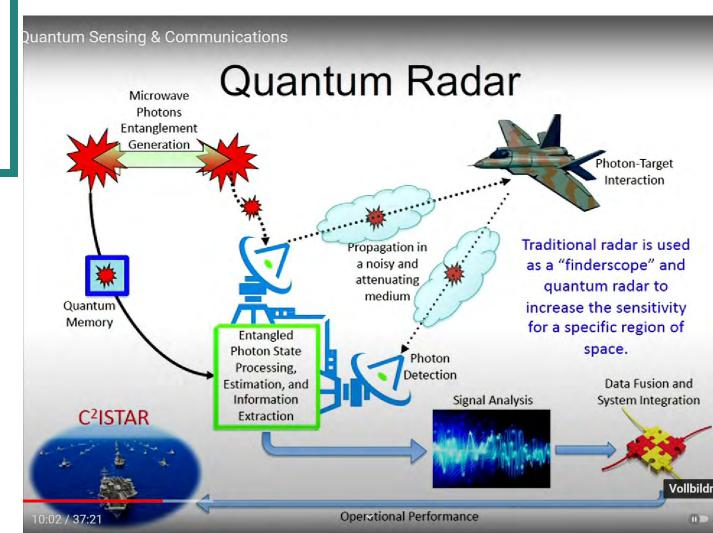
$$|\psi\rangle = \frac{|00\rangle + |11\rangle}{\sqrt{2}} \Rightarrow I_q(A:B) = 2$$

Perfect quantum correlations have **double mutual information** than perfect classical correlations.

Somewhat similar to cheating in poker using marked cards: the photons are the cards and the entanglement correlations are the marking in the cards

The Future of Quantum Sensing & Communications - YouTube


https://www.youtube.com/watc h?v=5uqiQ mP3PM Two photons in a quantum entangled state may have twice as much mutual information as two perfectly correlated classical entities. The use of this extra amount of correlation to better distinguish between signal photons and noise photons. In other words we can hide the signal photons in the environment noise and the entanglement correlations are the key to detect them .



Where can I find a Quantum Sensor?

Quantum Sensor

Color defects as a quantum system for sensing

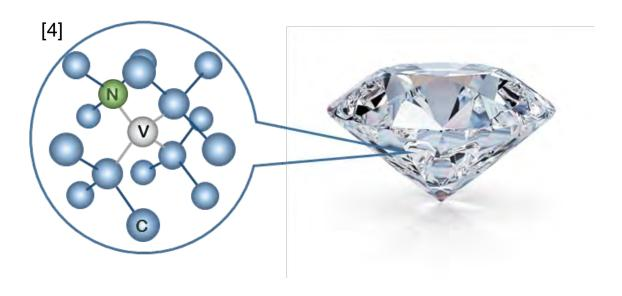


[1] R. S. Balmer et al., J. Phys.: Condens. Matter 21, 364221 (2009)

- [2] zen-diamond.de
- [3] MTI Corporation

What is the NV-Center in Diamond

Use Carbon



- Substituted nitrogen atom
- Carbon vacancy
- Can be manually created by Nitrogen-Implantation and annealing

[4] Spinnanoblog.com



New Approach: Fully integrated semiconductor quantum sensor

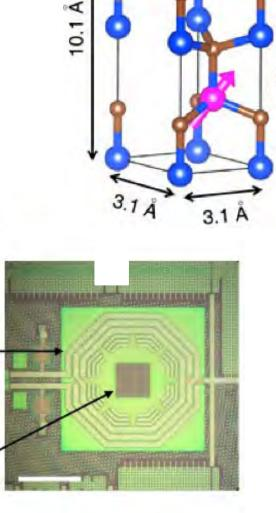
- Using SiC as host material for quantum sensors
- We can use Silicon Vacancy Centers to realize a quantum sensor
- We can build a microwave free quantum sensor
- We can integrate all necessary electronics on Chip
- The whole quantum sensor can be fabricated in a semiconductor clean room
- The price of a SiC quantum sensor would be much lower as a diamond quantum sensor
- The magnetic field sensitivity of such a quantum sensor would be the range of ~ $^{nT}/_{\sqrt{Hz}}$

Optical Pumping



Nano/ micro scale -> Photonics

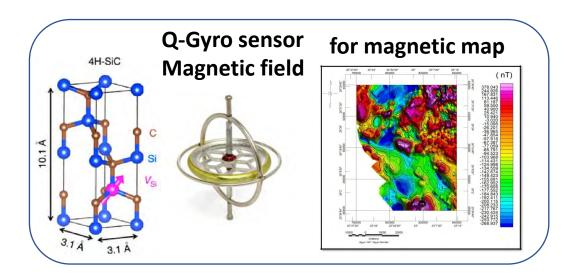




4H-SiC

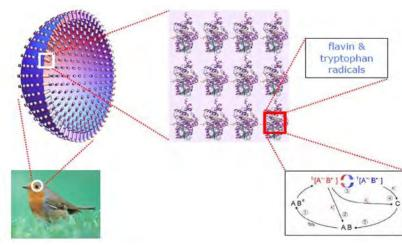
Optical Pump Beam Filter

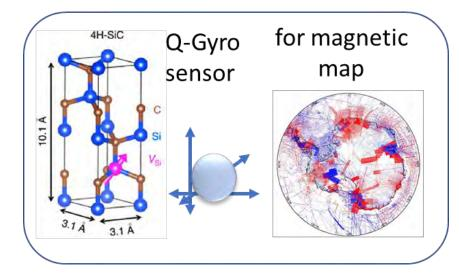
SC5.1 SoS: Q-Sensors for multi-modal, multi-physical and multi-scale digitalisation

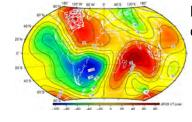


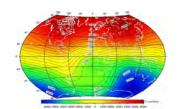
Can a 'quantum compass' help birds navigate via magnetic

field?









 $https://www.extremetech.com/extreme/200051\text{-}can-a\text{-}biological-quantum-compass-help-birds-navigate-via-magnetic-field}$

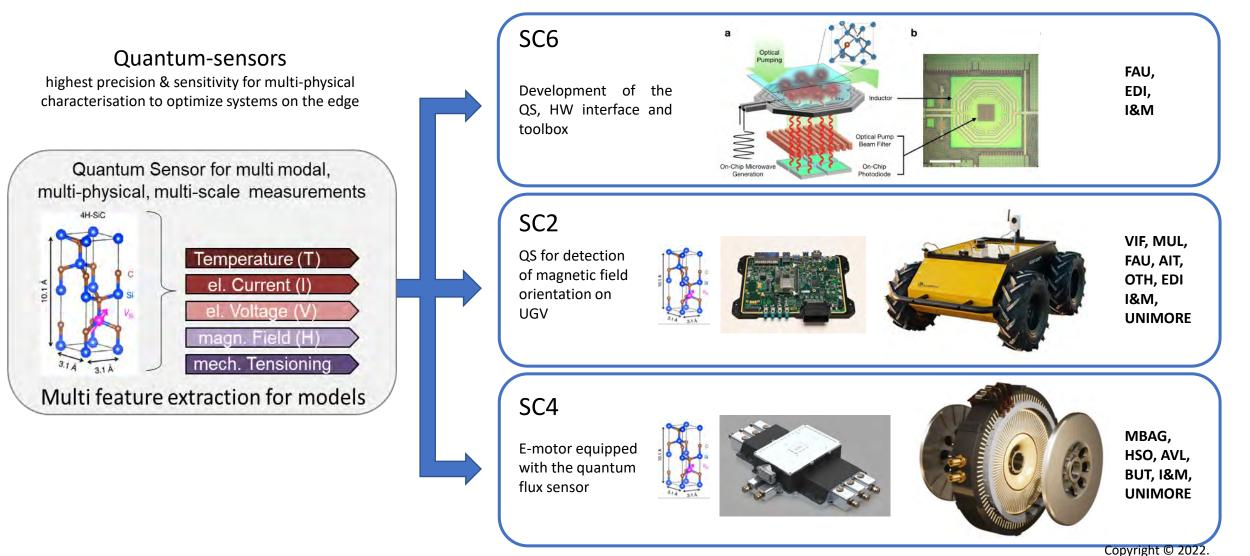
It's difficult to prove that a device said to be a quantum computer actually is one. While entanglement is a requirement for the quantum performance of machines like D-Wave, it is not a proof. But the remarkable abilities of birds to navigate using Earth's minute magnetic field are now similarly believed to depend on a biological quantum compass — although proving it is another story.

At a meeting of the American Physical Society this Wednesday in Texas, Peter Hore will be describing new experimental results that help explain how avian magnetoreception might actually work. Like many other organisms, birds have many special adaptions to help them navigate. In addition to the ability to detect things like polarized light, they have any number of ways they might use to sense magnetic fields. The idea that they use magnetic particles within the neurites coursing through their beaks, while conceivable, is no longer the best explanation for their abilities.

Closer inspection now suggests that those particles are just incidental iron concretions packaged in macrophages with no direct link to their nervous systems. A better way to try to do it, a way birds appear to have found, may be to use a chemical compass instead. The main idea is that light-activated chemical reactions occurring within the bird's eyes are sensitive not just to the strength of a magnetic field, but to its direction.

Enabling different application through quantum sensor technology

- The project is to **connect SC2**, **SC4** and **SC6** by **leveraging on the quantum sensor technology**.
- In fact the same QS technology will be integrated into different processing platforms thus enabling different applications in different SCs



Reference architecture for resilient, collaborative reasoning driven by multi-physics in harsh environment Fail-aware, predictive maintenance, self-diagnostic, self-monitoring, self-x, aprioi knowledge, empiric knowledge

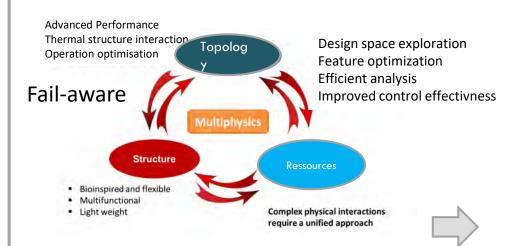
Highest precise & sensitive, multiphysical Quantum-sensors to optimize the system on the edge

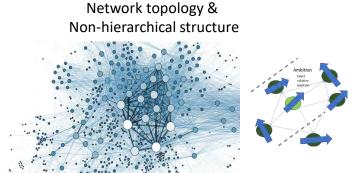
Resilient reasoning in In Distributed, collaborative, autonomous organizations (multi-agent)

Intelligence for sustainability

us & civil safety

in harsh environment





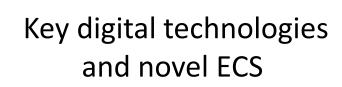


Trusted AI / Federated learning

Design of sustainable systems on the edge with optimized operation

Trusted tools to built AI-platforms for safety critical sectors

Symbolische regression



Noah, Jossip, Mathias

AI-READY "edge technology"

The disruptive way to sustainability, resource souverainity and civil safety

Warum? 2-3 Seiten

Final page: Thank you very much, Many greetings to Vienna





















